





Botanic Garden – Curitiba – PR

**Source: Touristic attractions of Curitiba - Melhores Destinos** 







Brazilian Orienteering Confederation Founded on 11th January, 1999 www.cbo.org.br



Paraná Orienteering Federation Founded on 31st May, 1998 www.fpo.esp.br



Gralha Azul Orienteering Club Founded on 19th April, 2006 www.coga.esp.br



## **INDEX**

Description	Pag3
Invitation	4
General Programme	5
Event Control	5
Organizing Committee	5
Entries	6
Rules	6
Classes	6
Embargoed Areas	7
Punching and Time Keeping	9
Maps	9
Terrain	9
Courses	9
Uniforms	9
City and Weather	9
Hotels / Hard Floor / Camping	11
Food	11
Transportation	11
Event T Shirt	12
Visas	12
Contacts	13
Support	13
Sponsor	14



## INVITATION

The Brazilian Orienteering Confederation (CBO), the Paraná Orienteering Federation (FOP), the Gralha Azul Orienteering Club (COGA) have the honour of inviting the orienteering family to participate in the XXIII Brazilian Orienteering Championship (WRE) that will occur from 20th to 24th April, 2022, in Curitiba and Quatro Barras — PR, Brazil.



### 1. GENERAL PROGRAMME

Date	Time	Programme	Venue
20 Apr 22 (Wed)	09h00 to 23h59	Delegations' arrival	CMC / Clube Santa Mônica.
21 Am 22	9h00 to 12h00	Model Events	CMC / UTFPR / Contrans Farm
21 Apr 22	15h00	Sprint Competition	UFPR Polytechnic Center
( <b>Thu</b> ) Holiday	17h00 to 18h30	Open and Sprint Competition Award Ceremonies	UFPR Polytechnic Center
22 Apr 22 ( <b>Fri</b> )	9h00	Long Course	Rio do Meio Quatro Barra- PR
	9h00	Middle Course	Rio do Meio
23 Apr 22	10h00 to 12h00	Pre-O	Quatro Barras – PR
(Sat)	19h00 to 20h30	Long and Middle Courses Award	Santa Mônica Clube de Campo
24 Apr 22	9h00	Relay	Santa Mônica Clube de Campo
(Sun) 11h00 Relay Award	Santa Mônica Clube de Campo		

### 2. EVENT CONTROL

IOF EA and Controller	Name	e-mail
IOF Event Advisor	Sérgio Luiz de Oliveira	sergioslopr@gmail.com
Assistant Controller	Edemar Paris	edemarps@yahoo.com.br

## 3. ORGANIZING COMMITTEE

What	Officials	E-mail
Event Director	Ademar R. H. Ruwer	ruwer66@gmail.com
Technical Director	Jader Messias Cheres	cheres13@gmail.com
Map Maker	Gelson Luiz Togni	gelsontogni55@gmail.com
Course Planner	Carlos Alberto Xavier	orientista.xavier@hotmail.com
Time Veening	Luciano de Oliveira	orientista.oliveira@gmail.com
Time Keeping	Carlos Henrique S de Araújo	henriquecey@hotmail.com
Security	Carlos Eduardo Ortiz Nunes	ortiznunesdu@gmail.com
Security	Cláudio José Bozza	claudio-bozza@celepar.pr.gov.br
	Edinéia Roniak dos Santos	dinaroniak@gmail.com
	Denise Correa da Luz	denise_cluz@hotmail.com
Secretariat	Symone Hernandes	janimararempel@gmail.com
	Janimara Lopes de Melo Rempel	simonehernandes@hotmail.com
	Diego Azambuja Coelho – CMC	dacpalau@gmail.com
Marketing	Raul Marques Pereira Friedmann	raulfriedmann@gmail.com



#### 4. ENTRIES

- a. https://www.cbo.org.br/evento/935
- b. It is mandatory to register as a foreigner in the CBO system:
- c. Entries in the CBO system only (see remarks for Elite classes).
- d. Payment with credit card only.
- f. Classes M/W21 Elite are part of the **IOF WORLD RANKING EVENT** (**WRE**). For these classes it is **MANDATORY** to register via **IOF EVENTOR** also (no payment required at Eventor). If you do not have an IOF ID you must register yourself in the EVENTOR previously. Access to the IOF Eventor: http://eventor.orienteering.org/events. After clicking in "**create a new account**" follow the steps.
  - g. Deadlines and costs according to the table below:

DESCRIPTION	ENTRIES DEADLINES / COSTS In Brazilian Reais		
	15/08/2021	15/12/2021	20/03/2022
LONG and MIDDLE courses - "Elite Classes" (WRE)	R\$ 170,00	R\$ 190,00	R\$ 210,00
LONG and MIDDLE courses – all other classes	R\$ 130,00	R\$ 150,00	R\$ 170,00
SPRINT course, "Elite Classes" (WRE)	R\$ 70,00	R\$ 80,00	R\$ 90,00
SPRINT course, all other classes	R\$ 60,00	R\$ 70,00	R\$ 80,00
Relay course – per team member	R\$ 40,00	R\$45,00	R\$ 50,00
PRE-O course	R\$ 20,00	R\$ 20,00	R\$ 20,00
SI-Card rent	R\$ 10,00	R\$ 10,00	R\$ 10,00
Lost SI-Card cost	111 12	R\$ 250,00	
Open courses LONG or MIDDLE. No award. Cost per course		R\$ 100,00	

- h. Lists of registered participants will be available at CBO website.
- i. After 23h59min of 20th March, 2022, all entries will be processed in the open courses.
- j. Refund available, by runner requirement via E-mail: marcelinojaques@yahoo.com.br. See details below:

Deadline	Percentage refunded
Until 15th October, 2021	90% of paid amount
Until15th December, 2021	50% of paid amount
Until 20th March, 2022	25% of paid amount

1. No refund after 20th March, 2021

#### 5. RULES

According to the IOF rules.

#### 6. CLASSES

All IOF classes



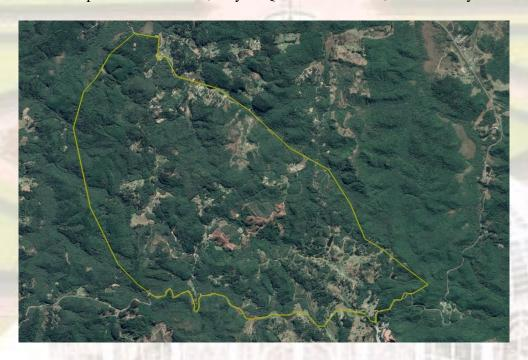
#### 7. EMBARGOED AREAS

According to the descriptions below:

a. **UFPR** (Federal University of Parana)- Sprint courses, placed at 100, Colonel Francisco H. dos Santos Avenue, 100 - Jardim das Américas, Curitiba – PR. It is only 6 Km (18 minutes) from Curitiba downtown.



b. Werneck Farm – Long and Middle courses. Area located on D. Pedro II Avenue (old Graciosa roadway) – São Pedro Chapel in Rio do Meio, City of Quatro Barras- PR, 40 km Away from Curitiba.





c. **CONTRANS Farm** – Model Event area, placed on Vicente Vidolin Road in Quatro Barras- PR, 34,6 Km Away from Curitiba.



e. **Santa Mônica Clube de Campo** (Santa Monica Country Club) – Relay Area No. 2. It is placed on Regis Bittencourt (BR-116) Highway - Km 6, in Colombo –PR. Only 15 minutes from Curitiba downtown; f.





g. **Curitiba Military School** – Event Centre and Sprint Model Event. This area is placed on Conselheiro Thomás Coelho Square - Tarumã, Curitiba - PR. Only 5,9 Km (19 minutes) from Curitiba downtown.



#### 8. PUNCHING AND TIME KEEPING

This competition will use Sport-Ident punching system. Register your SI number upon registration to the event. Sportident SI-card can be rented for R\$10,00. An additional fee of R\$250,00 will apply in the event of loss of SI-card.

#### **9. MAPS**

2021/2022 by Gelson Togni following Map Standards ISOM2017-2 and ISSPrOM 2019-2. Maps scales according to the IOF rules.

#### 10. TERRAIN

- 1. Relay: Campus of UFPR, rich in buildings, streets and other details.
- 2. Long and Middle courses have a variety of terrain and vegetation as open fields, native forest and pine reforestation.
- 3. Bulletins 2 and 3 will bring further information on terrain.

#### 11. COURSES

Statistic data available in bulletin 3.

#### 12. UNIFORMS

According to IOF rules.

#### 13. CITY AND WEATHER

**1. Curitiba** is the capital of Paraná, one of the three States that make up the Southern Region of Brazil. Its official foundation dates from March 29, 1693, when the Chamber was created.

In the 17th century, its main economic activity was mining, combined with subsistence agriculture. The next cycle, which lasted through the 18th and 19th centuries, was that of the tropeira activity, derived from cattle raising. Tropeiros were cattle drivers who circulated between Viamão, in Rio Grande do Sul, and Feira de Sorocaba, in São Paulo, leading cattle whose final destination was Minas Gerais. The long road and the bad weather meant that the tropeiros ha to make stops, waiting for the end of the harsh winters, in farms like those located in the "fields of Curitiba". The tropeiros had customs like the ground fire to roast the meat and tell "stories", the typical accent, the mate (local tea herb) with hot water in the gourd (the Indians used it in the form of tererê, with cold water), the use of wool ponchos, the opening of paths and the foundation of villages.



By the end of the 19th century, with the cycle of yerba mate and wood in expansion, two events were very marked: the mass arrival of European immigrants and the construction of the Paranaguá-Curitiba Railway, connecting the Coast to the First Paraná Plateau.

Immigrants - European and from other continents -, throughout the 20th century, gave a new connotation to the daily life of Curitiba. Their ways of being and doing became so incorporated into the city that today there are many ethnic and civic parties from Curitiba, dance, music, cooking, expressions and the memory of their ancestors. This is represented in the various immigration memorials, in public spaces such as parks and municipal woods.

The "mythical immigrant of work" (observation of the poet Paulo Leminski, who died in the last century), combined with municipal management without breaking continuity, ended up creating a planned Curitiba - internationally awarded, in urban management, environment and public transportation.

The Paraná State capital, formed on a plateau 934 meters above sea level, lacking landscape landmarks offered by nature, ended up creating its main references for science and the human hand.

In the 20th century, in the scenario of the planned city, the industry strongly joined the economic profile previously based on commercial activities and the service sector. The city faced, especially in the 1970s, accelerated urbanization, largely caused by migrations from the countryside, arising from the replacement of agricultural labor by machines.

Curitiba now faces the challenge of a large metropolis, where the urban issue is rethought under the humanist approach that the city is primarily of those who live in it. Its people, an admirable melting pot that brought together foreigners from all parts of the world and Brazilians from all corners, teaches in everyday life the art of meeting and living together. Curitiba is reborn every day with hope and work in its veins, as in the dawns of its pioneers.



Tingui Park



The "Eye" Museum – Curitiba – PR

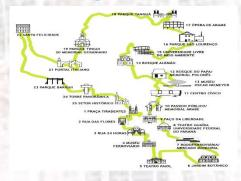


**Panoramic Bus in Curitiba** 



Tangua Park

The Wire Opera- Curitiba - PR



Source: Touristic points in Curitiba - Melhores Destinos



2. Quatro Barras keeps in its history and in its territory the first paths of Paraná. For more than a hundred years, the region was divided between Curitiba, Campina Grande do Sul and Piraquara, until on November 9, 1961, with Law No. 4,338 / 61, the municipality was officially created. The name of the city refers to the bars of the rivers Canguiri, Timbu, Bracajuvava and Capitanduva. With an area of 169.47 km² and 37 neighborhoods, the municipality has a population of approximately 22 thousand inhabitants, formed predominantly by Italians, Portuguese, Poles and Germans. Available at:

https://www.quatrobarras.pr.gov.br/pagina/78\_Historia-da-Cidade.html ]





Source: Touristic points in Curitiba - Melhores Destinos

Climate of Curitiba and its metropolitan region: in the autumn-winter there are common small "summer" periods, periods of sun in which the daily temperature varies more, usually between 10 and 22 degrees, but can also vary from 8 to 25 degrees with some frequency. The duration of summer holidays varies considerably, especially after the year 2000. In general, summer holidays last for around 10 days, and can last for less than 1 week and up to an entire month. There are also periods of intense cold, more or less constant, where there is the consecutive invasion of cold fronts and polar masses. These periods are marked by 2 or 3 days of cloudy and cold weather, with temperatures slightly fluctuating, around 8 to 15 degrees throughout the day, giving way to sunny and cold days, with temperatures varying more, falling below 5 ° C at night and staying between 14 and 18 degrees in the afternoon. These periods are also remarkably windy

#### 14. HOTELS, HARD FLOOR AND CAMPING

The organization will offer hard floor and camping areas. There is a variety of options in hotels in Curitiba. Further information in the next bulletin.

#### 15. FOOD

It will be published in bulletin 2.

#### 16. TRANSPORT

a. **Airport:** Afonso Pena International **Airport**, in São José dos Pinhais, 15 Km from Curitiba downtown.



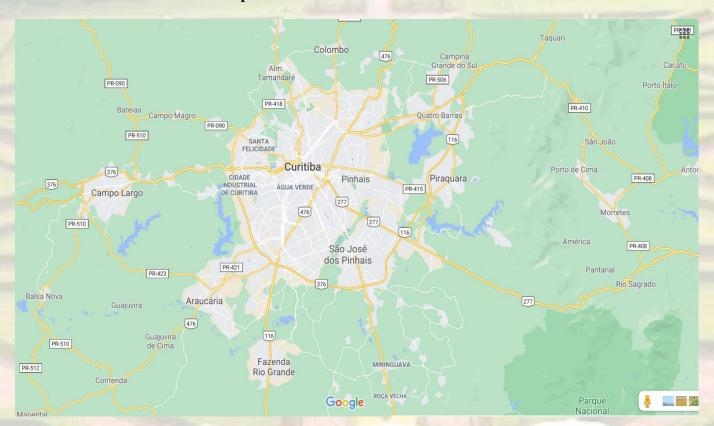
#### b. Distance - Curitiba to other Brazilian cities:

C:4.	Distance
City	Distance
Aracaju	2595 Km
Belém	3193 Km
Belo Horizonte	1004 Km
Boa Vista	4821 Km
Brasília	1399 Km
Campo Grande	1006 Km
Cuiabá	1718 Km
Florianópolis	310 Km
Fortaleza	3541 Km

City	Distance
Goiânia	1210 Km
João Pessoa	3205 Km
Maceió	2871 Km
Macapá	4013 Km
Manaus	4036 Km
Natal	3365 Km
Palmas	2076 Km
Porto Alegre	716 Km
Porto Velho	3135 Km

City	Distance
Recife	3078 Km
Rio Branco	3669 Km
Rio de Janeiro	852 Km
Salvador	2385 Km
São Luís	3301 Km
São Paulo	408 Km
Teresina	3143 Km
Vitória	1359 Km

#### c. Curitiba and its metropolitan area.



#### 17. EVENT T-SHIRT

Event T-shirt by Angelita Viana (www.angelitaviana.loja.com.br). Available sizes SS, S, M, L and LL, also in baby look. Order it by e-mail: roupasorientacao@hotmail.com.

#### **18. VISAS**

Some people do not need a visa to visit Brazil because they hold a passport from a country that Brazil has a visa exemption agreement with. For more information, see: <a href="http://www.portalconsular.itamaraty.gov.br/vistos">http://www.portalconsular.itamaraty.gov.br/vistos</a>



#### 19. CONTACTS FOR FURTHER INFORMATION

Clube de Orientação Gralha Azul – COGA – Organizing club

Website: www.coga.esp.br

Ademar Roque Hippler Ruwer – **Event Director** *Mobile* (+55 41) 99193-1333 – Whatsapp – E-mail: **ruwer66@gmail.com** 

### **Ademar Roque Hippler Ruwer**

**Event Director** 

Sérgio Luiz de Oliveira IOF Event Advisor

# **Support:**

















SECRETARIA MUNICIPAL DO ESPORTE, LAZER E JUVENTUDE







# **Sponsor:**

